G·M·BROWN



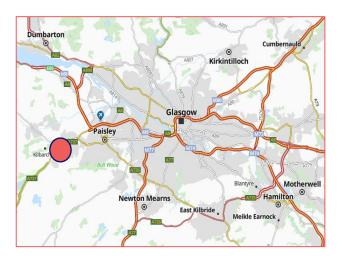
FOR SALE

INDUSTRIAL DEVELOPMENT OPPORTUNITY WITH FULL PLANNING CONSENT

2.25 ACRES

BEITH ROAD, JOHNSTONE, PA5 0AZ

- Full planning for 13 light industrial units
- Each unit = 1,668 SQ FT
- Total developable GIA = 21,684 SQ FT
- May be suitable for alternative uses, subject to planning
- Historically benefitted from planning for 26 residential units
- Also benefitted from historic outline planning for a care home



LOCATION

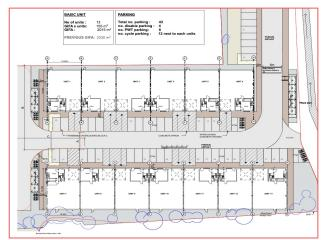
The subjects are located within Johnstone which is situated within the Renfrewshire Local Authority Region approximately 15 miles west of Glasgow City Centre.

More specifically the site is situated on the south side of Beith Road opposite West Johnstone Learning Centre & Cochrane Castle Primary School.

The A737 is situated just 1 mile north that connects with the M8 at Glasgow Airport in turn connecting with the M74 and M77 beyond.

Nearby public transport links are provided with regular bus services operating on Beith Road whilst Milliken Park Railway Station is just a 10-minute walk north.

PROPOSED INDUSTRIAL LAYOUT





DESCRIPTION

- Development opportunity with full planning consent for 13 x light industrial units
- Each unit = 1,668 SQ FT
- Total developable GIA = 21,684 SQ FT
- Link to planning portal here <u>HERE</u>

Previous planning consents include;

- 26 residential units; 8 semi-detached houses and 18 flats
- · Outline planning for nursing home

All planning queries should be made to Renfrewshire Council Planning Department on 0300 300 0144.

SITE AREA

2.25 Acres

ASKING TERMS

Offers are invited for our client's heritable interest with the benefit of the existing planning consent.

VIEWING & FURTHER INFORMATION

Gregor M Brown

0141 212 0059

info@gmbrown.co.uk

G·M·BROWN
0141 212 0059
www.gmbrown.co.uk

6921 26/4/2018

Officer's ID / Date

REN32059

TITLE NUMBER

ORDNANCE SURVEY NATIONAL GRID REFERENCE

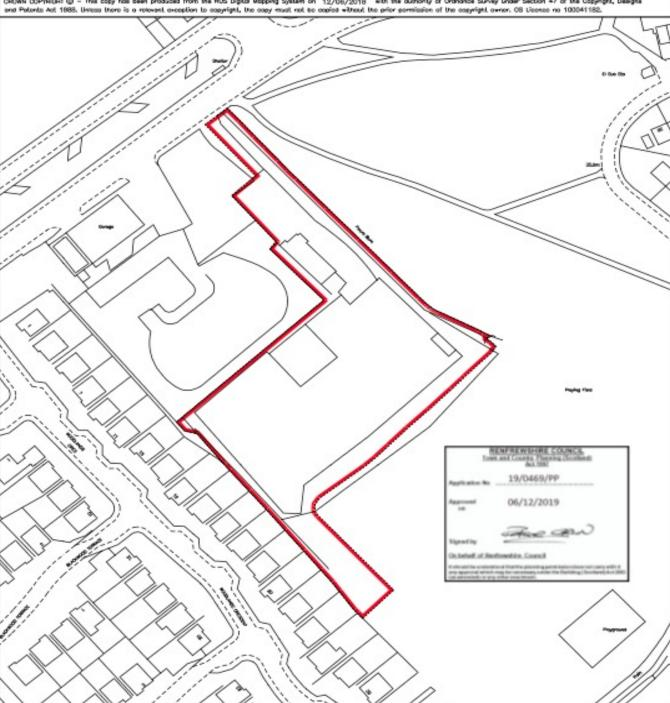


NS4161NE NS4261NW NS4162SE NS4262SW

Survey Scale

70m

CROWN COPYRIGHT (I) - This copy has been produced from the ROS Digital Mapping System on 12/06/2018 with the authority of Ordnance Survey under Section 47 of the Copyright, Designs and Patents Act 1988, Unices there is a relevant exception to copyright, the copy must not be copied without the prior permission of the copyright owner. OS Discouse no 100041182.



G M Brown Property Consultants Ltd on their behalf and for the Vendors or Lessors of this property whose Agents' they are, give notice that: 1. These particulars are set out as a general outline only for guidance to intending Purchasers or Lessees, and do not constitute any part of an offer or contract. Details are given without any responsibility and any intending Purchasers, Lessees or Third Parties should not rely on them as statements or representations of fact, but must satisfy themselves by inspection or otherwise as to the correctness of each of them. 3. No person in the employment of G M Brown Property Consultants Ltd has any authority to make any representation warranty whatsoever in relation to this property. 4. Unless otherwise stated, all prices and rents are quoted exclusive of VAT. Subject to contract. AUGUST 2023