PRIATE VIEWS OF COMPARISON OF

Circular 13, Unit B, Gascoigne Road, Barking, IG11 7HP



The unit has been extensively refurbished to an excellent specification, including two secure yards, loading doors on two elevations, modern office accommodation positioned over two levels and a minimum clear height of 10.3m.

Unit B Circular 13 occupies a highly prominent position to the A13, with approximately 243,719 vehicles passing the site on an average day of the year.



Minimum clear height of 10.3m and 11.4m to the apex

Newly refurbished warehouse



Up to 36m yard depth



65 parking spaces (EV ready infrastructure)



7 electrically operated dock level access doors



Secure yards on two elevations



Ready to use sprinkler system



6 electrically operated level access doors



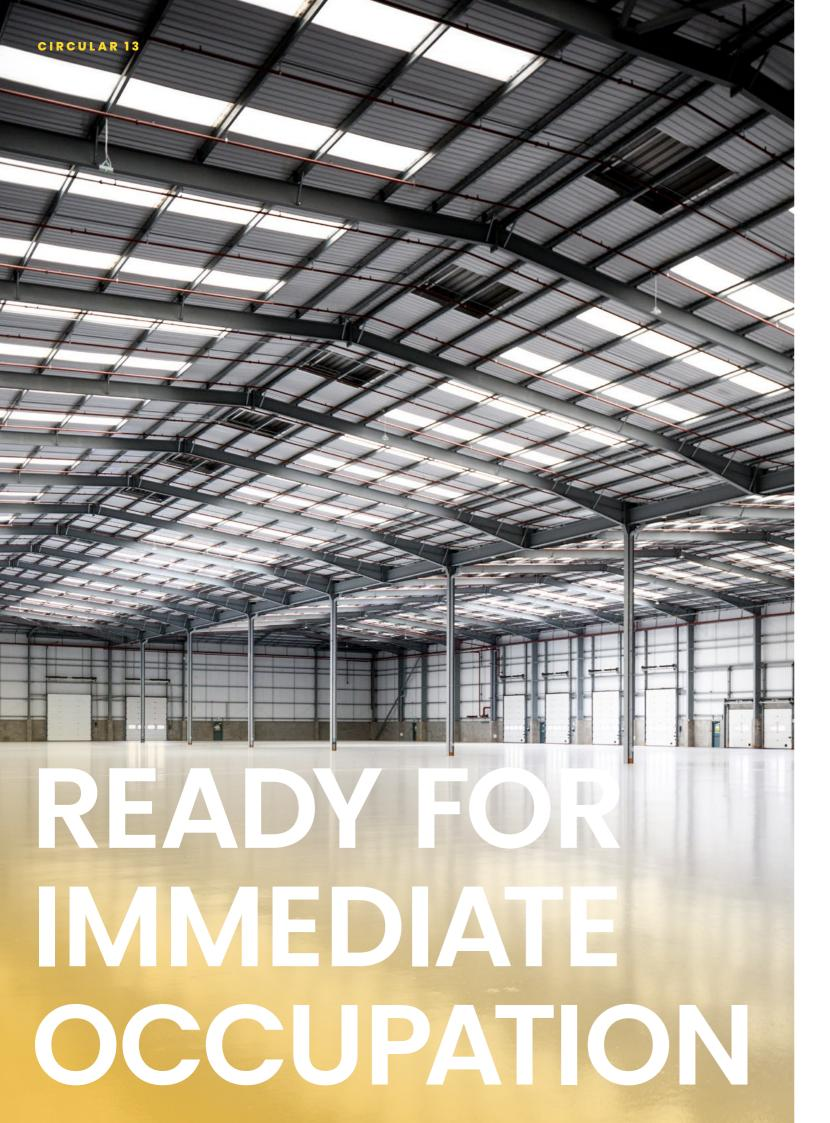
High-spec offices with ready made breakout space



ACCOMMODATION

Area	Sq Ft	Sq M
Warehouse	88,512	8,223
Ground Floor Offices	5,016	466
First Floor Offices	5,016	466
Total GEA	98,544	9,155







NEW LED LIGHTING AND PIR SENSORS TO OFFICES




NEW HIGH EFFICIENCY VRF HVAC SYSTEM



STAFF SHOWER FACILITIES



EXTERNAL BIKE STORAGE



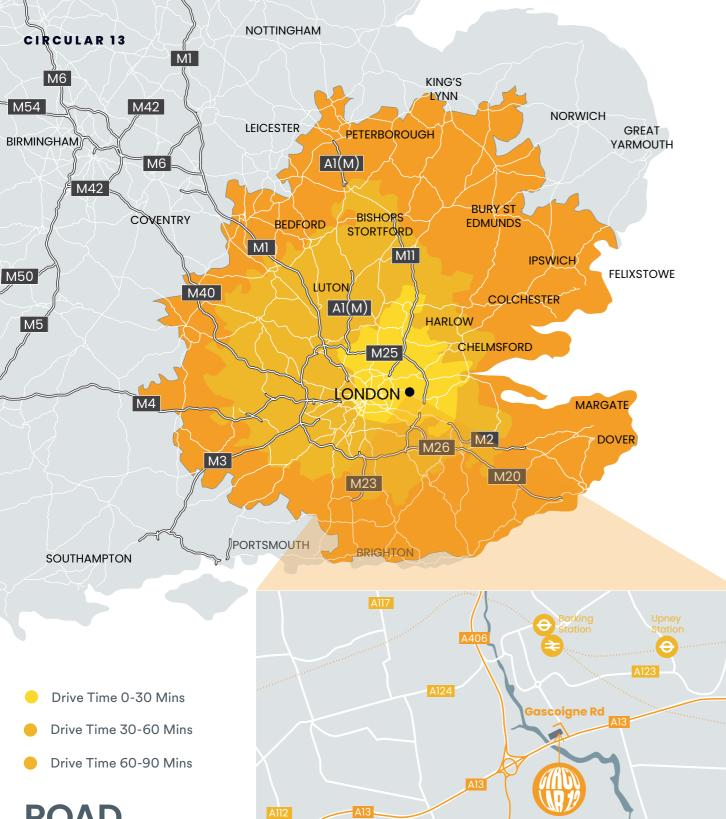
ROOF LIGHTS











ROAD DISTANCES

Location	Miles	
A13	0.1	City
A406	0.6	M11 (
A1020	0.8	Cen
Barking Station	1.1	M25
London Wholesale Markets	3.5	Tilbu
A12	4.4	Long

City Airport	5.0
M11 (J4)	6.3
Central London	10.4
M25 (J30)	10.9
Tilbury Docks	16.3
London Gateway	19.3

WITHIN ONE OF THE FASTEST GROWING LONDON POPULATIONS

Circular 13 is located on Gascoigne Road, immediately to the north of Alfreds Way (A13). The A13 offers direct access to East London / Essex including Rainham, Purfleet and Basildon.

The westbound carriageway of the A13 is accessed via the A406 roundabout providing direct access into Central London. The property is located approximately 0.7 miles south of Barking and 2.6 miles north of Beckton. In terms of rail connectivity, the unit is ideally located within 1.1 mile of Barking Station, a half an hour commute to Central on the District Line.

Bus route 62 services the estate & connects to Barking, Upney, Becontree and Chadwell Heath stations.

6,440,961

People in a 30 minute drive

13,449,581

People in a 60 minute drive

18,737,428

People in a 90 minute drive





Less than 0.1 miles to A13 0.6 miles to A406



87.7% NVQ1 Qualified



9% Employed in manufacturing, transport and storage sectors



3,669,409 People within 10 Miles





Richard Harman +44 (0) 7776 200 143 richard.harman@dtre.com

Alice Hampden-Smith +44 (0) 7508 371 884 alice.hampden-smith@dtre.com

Claudia Harley +44 (0) 7483 068 035 claudia.harley@dtre.com



Freddie John +44 (0) 7788 394 341 fjohn@geraldeve.com

Josh Pater +44 (0) 7782 271 355 jpater@geraldeve.com



Stephen Richmond +44 (0) 7771 900 682 stephen.richmond@altusgroup.com

Tom Booker +44 (0) 7584 237 141 tom.booker@altusgroup.com

For the joint agents and the vendors or lessors of this property whose agents they are, give notice that: 1) The particulars are set out as a general outline only for the guidance of intending purchases or lessors and do not constitute, nor constitute part of, an offer or contract. 2) All descriptions, dimensions, references to condition and necessary permission for use and occupation, and other details, are given in good faith and are believed to be correct but any intending purchasers or tenants should not rely on them as statements or representations of fact but satisfy themselves by inspection or otherwise as to the correctness of each of them. 3) No person in the employment of the joint agents has any authority to make or give any representation or warranty whatever in relation to this property. April 2024. Designed & produced by CORMACK - cormackadvertising.com